

# WISCONSIN DEPARTMENT OF TRANSPORTATION I-794/HOAN BRIDGE PROJECT TOWN HALL MEETING





# Purpose of Meeting/Agenda

- Introduction
- Share purpose and need for project
- Discuss scope of improvements
- Share proposed schedule of improvements
- Obtain input and answer questions





#### Opened to traffic in 1977.

- The Hoan Bridge and Lake Interchange is responsible for hundreds of millions of dollars of south shore community development.
- The Hoan carries over 40,000 vehicles per day, the Lake Interchange carries 54,900 vehicles per day.

- Serves Mitchell International Airport and Port of Milwaukee.
- Provides direct connection between Bay View and Marquette Interchange.
- Important for movement of passengers/cargo.
- Milwaukee's South Side/Bay View, St. Francis, Cudahy, South Milwaukee and Oak Creek all continue to benefit from the Hoan's connection.




- WisDOT participating in the Lakefront Planning Commission
- Community involvement will be essential in the success of this project.




## **Purpose and Need**

- Hoan Bridge subject of periodic in-depth structural and condition inspections.
- Latest inspection was initiated in 2010.
- Findings indicate that the structural integrity remains intact and safe.
- A number of repairs were identified which should be performed within the next 5 years.




## **Purpose and Need**

- Last year, the underdeck netting project was completed at about \$7 million.
- The 2010 southern deck repair was approx. \$300,000.
- Work continues on the current \$7.5 million Hoan Bridge project to patch and repair areas between just south of Carferry Drive ramps to just north of the Michigan Street ramps.
- Maintenance costs will continue to increase if a long-term solution is not implemented.



## Purpose and Need





#### □ Hoan Bridge:

- Remove, replace the existing bridge deck and make structural modifications.
- Repaint the bridge steel.
- Rehabilitate in its current configuration between Lincoln Avenue to the south and the Lake Interchange (near Chicago Street) to the north.

HOAN BRIDGE

- Lake Interchange (junction of I-794 from the Milwaukee River to the Hoan Bridge):
  - Perform concrete overlays and surface repairs on existing structures.
  - There is still significant life in these structures
    - 20 to 25 years.
  - The Lake Interchange ramps will not be reconfigured.



- I-794 east/west (between the Marquette Interchange to the beginning of the Lake Interchange):
  - Remove and replace bridges with new structures.



#### **Bicycle and Pedestrian Considerations**

- Review feasibility of bicycle and pedestrian facility alternatives
- Considerations
  - Traffic operations and safety for all
  - Americans with Disabilities Act compliance
  - Need/probable use
  - Availability of alternatives
  - Estimated additional cost





# Schedule

TASK	TIMEFRAME
Bicycle/Pedestrian Feasibility Review	Summer/Fall 2011
Preliminary/Final Design	Fall 2011 – Summer 2013
Construction Work will be phased to keep Milwaukee open for business. A thorough traffic management plan will maximize traffic flow.	Summer 2013 – Summer 2016



#### Contacts

Brian Roper, P.E. Project Supervisor	Phone: (262)548-6450 E-mail: brian.roper@dot.wi.gov
Carolynn Gellings, P.E.	Phone: (262) 548-8716
Project Manager	E-mail: carolynn.gellings@dot.wi.gov

